







# The Northern Territory is the ultimate road trip holiday destination

A driving holiday is one of the best ways to see the Northern Territory. Whether you are a keen adventurer longing for the open road or you just want to take your time and tick off some of those bucket list items – the NT has something for everyone.

## Legend



2 Wheel-drive (2WD)

\*



4 Wheel-drive (4WD)<sup>◊</sup>



Destination highlights



Swimming in designated areas\*



Aboriginal culture

♦ Some attractions and routes are accessible by 4WD only and may require extensive recovery gear. Please consult local guides, roadreport.nt.gov.au/home or nt.gov.au/leisure/parks-reserves for specific advice on accessibility

\* If a waterway does not have a swimming area sign, do not swim in this area. There may still be danger if there is no sign. Do not swim in adverse conditions such as thunderstorms or severe flooding. Remember to be Crocwise.

All maps and attractions in this guide represent journeys and are not to scale. Drive times are approximate and some permits may apply. Information correct at time of publishing. Please check local conditions before starting your journey.

# **Contents**

#### **^~~~~**

# **Short Road Trips (2 - 5 days)**

Waterfall hopping around Litchfie	ld National Park 8
B Kakadu National Park explorer	10
Katherine and Nitmiluk Gorge exp	olorer 12
Alice Springs explorer	14
Uluru and Kings Canyon highlights	s 16
Alice Springs, Uluru and Kings Car	yon – Red Centre Way 18

#### ••••••

# Long Road Trips (6+ days)

G	The Gulf and Victoria River region – Savannah Way	24
H	Kakadu and Katherine – Nature's Way	28
D	Katherine and Arnhem Land – Arnhem Way	30
D	Alice Springs, Tennant Creek and Katherine regions – Binns Track	32
K	Alice Springs to Darwin – Explorers Way	34
	Map of the Northern Territory	22
	Parks and reserves facilities and activities	38
	Festivals and Events	42

#### Cover Image

West MacDonnell Ranges.

- 1. Ellery Creek Big Hole, West MacDonnell National Park.
- 2. Finke River night sky, Finke Gorge National Park.
- 3. Ulu<u>r</u>u-Kata Tju<u>t</u>a National Park.
- 4. Wangi Falls, Litchfield National Park.



Permit to visit and travel

on Aboriginal land

**Book your National** 

Park Pass

#### ••••••

#### Driving safety tips

The standard Australian Road Rules apply in the Northern Territory. Please ensure you stick to the speed limit at all times, always wear a seatbelt and be respectful of other road users. Most of the main roads in the Northern Territory are in good condition and suitable for all vehicle types. Large road trains are common on main Territory roads. When driving remotely, please ensure you have the required **permits**, enough fuel and appropriate recovery equipment specific for the area you are travelling to. For more information on how to keep safe on NT roads please visit: nt.gov.au/driving/safety

#### Mobile network coverage

Most built up areas throughout the Northern Territory have mobile network coverage, however if you are travelling remotely (i.e. Kakadu National Park or Kings Canyon in Watarrka National Park), you may not have full service at all times.

There are Wi-Fi hotspots located at some of the more remote tourist sites in the Northern Territory. Make sure to upload your favourite road trip moments to Facebook or Instagram at these locations and tag #NTaustralia.

#### Personal safety

It's important to remember that no matter what time of year it is, to always keep hydrated, wear a hat, be sun smart and dress to the conditions.

Always tell someone where you're going.

For further detailed information visit: northernterritory.com/plan/useful-information/safety-information

#### Accessible travel tips

For planning information covering accessible accommodation and attractions visit: northernterritory. com/plan/useful-information/accessibility















#### Visitor Information Centres

There are tourism information centres located in major centres throughout the Northern Territory. We recommend stopping by for the best on-ground and up-to-date advice on things to see and do in the area.

#### **Darwin**

Top End Travel and Information Centre

Telephone: 08 8980 6000
Free call in Australia: 1300 138 886
Email: info@tourismtopend.com.au
Website: tourismtopend.com.au

#### Katherine

Katherine Visitor Information Centre

Telephone: 08 8972 2650
Free call in Australia: 1800 653 142
Email: visitor@ktc.nt.gov.au
Website: visitkatherine.com.au

#### **Tennant Creek**

Tennant Creek Visitor Information Centre

Telephone: 08 8962 1281 Free call in Australia: 1800 500 879 Email: info@discoverca.com.au Website: discovercentralaustralia.com

#### Alice S prings

Alice Springs Visitor Information Centre

Telephone: 08 89525 800 Free call in Australia: 1800 645 199 Email: info@discoverca.com.au Website: discovercentralaustralia.com

# Where to book your National Park Pass

#### Kakadu National Park

Website: www.parksaustralia.gov.au/kakadu

**Uluru-Kata Tjuta National Park**Website: www.parksaustralia.gov.au/uluru

All other NT Parks (where passes apply)

Website: nt.gov.au/parks

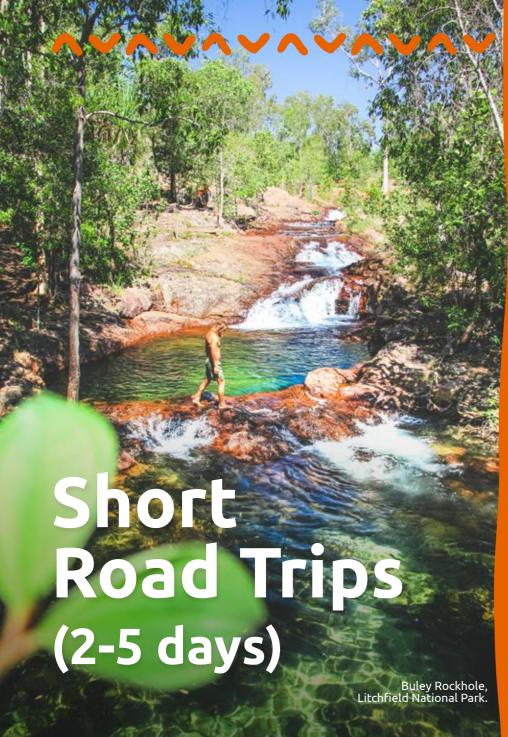
#### Share your road trip

Instagram @NTaustralia

Tag us **#NTaustralia** 

Upload photos northernterritory.com/share-your-photos






to recharge the batteries or perhaps you want to fill your long weekend with jam-packed adventure? One of the Northern Territory short break road trips will tick every box, suitable for all budgets and travel parties. Check itineraries covering natural icons, cultural experiences your journey.





# Aiming for a quick getaway out these 2 - 5 day road trip and hidden gems to visit on









### Waterfall hopping around Litchfield **National Park**



START | Darwin Darwin



### Kakadu National Park explorer



**START** Darwin Darwin



4 DAYS

### Katherine and Nitmiluk Gorge explorer




START **END** Darwin Darwin

## 









**Alice Springs** explorer



**START END** Alice Alice Springs Springs



4 DAYS

### **Uluru and Kings** Canyon highlights



**START END** Uluru Uluru




Alice Springs, Uluru and Kings Canyon Red Centre Way



**START** Alice Springs or Uluru

**END** Alice Springs or Uluru









Litchfield National Park is the perfect getaway to spend with family and friends. You can make it as active or as relaxed as you want with plenty of short walks, waterholes and waterfalls to see. Grab some classic road trip snacks and stock up on plenty of water and sunscreen and make sure your road trip music playlist is sorted.

#### **DAY ONE**

#### Darwin to Litchfield (Wangi Falls)

From Darwin, head south along the Stuart Highway turning onto Cox Peninsula Road towards Berry Springs. Here, you can check out the **Berry Springs Nature Park** where you can try out the first waterhole of many more to come.

Continue along the Cox Peninsula Road, turn left onto Litchfield Park Road and head towards your first waterfall in Litchfield National Park. Wangi Falls boasts not one but two waterfalls that cascade into a large swimming hole. The popular swimming spot is located next to a green lawn area with barbecue facilities for a perfect picnic spot. If you forget to bring your own food, you can purchase lunch from the Wangi Falls Café.

#### **DAY TWO**

#### Litchfield to Adelaide River

Spend another day in Litchfield and uncover more waterfalls. Top swimming spots include Florence Falls and Buley Rockhole, and it's worth your while travelling to the smaller spots such as Walker Creek, Greenant Creek/Tjaetaba Falls and the Cascades. They all have moderate walks no more than 4km return, however please ensure you are well prepared (sun protection and water). Don't leave Litchfield without getting the ultimate photo in the looming silhouette of a termite mound (you'll find both cathedral and magnetic termite mounds in the Top End).

Head back to the Stuart Highway and continue for 30 minutes to the township of Adelaide River – an important location in the Top End's military history. Wander through the Adelaide River War Cemetery for a deeper understanding of the impact WWII had on this part of Australia.

Head back to Darwin along the Stuart Highway. This is roughly a two hour drive.

#### Food and Drink

Berry Springs Tavern, Wangi Falls Café (closes 3pm daily), Litchfield Café, Bar and Bistro, Batchelor Butterfly Farm, and Adelaide River 303 Bar


#### Accommodation

**Book your camping spot** within Litchfield or head to the nearby town of Batchelor for a range of accommodation options.

Tours and activities
Territory Wildlife Park, Barramundi
Adventures Darwin, Pell Airstrip,
NT Adventure Park and
Batchelor Museum



Book your Litchfield Park Pass: nt.gov.au/parks



# Optional add-on

# Dundee Beach or Crab Claw Island

Instead of heading straight into Litchfield on day one, why not check out **Dundee Beach** or **Crab Claw Island Resort** – both are fast becoming known for the best fishing spots in the Top End. It's one of the most relaxed places to set up camp and enjoy ocean views! Allow two days to get the most out of this area. If you're a keen angler then book your **fishing charter** in advance. (Also, don't forget to register to catch a **Million Dollar Fish**).

#### Top End Safari Camp

Combining unique Top End activities with an amazing outback glamping experience – adding on the **Top End Safari Camp** to your Litchfield itinerary is an adventure you won't forget. Situated in an exclusive location off the Finnis River system, the camp showcases some of the best activities and experiences the Top End has to offer. You will stay overnight in deluxe lotus belle tents which have an open air shower and shared toilet facilities. The camp provides you with everything you need to immerse yourself in nature and experience a once-in-a-lifetime Top End adventure.







Make the most out of a trip to the Top End and visit the world-renowned Kakadu National Park. Recognised for both its cultural and natural importance, Kakadu National Park is a must do when travelling to the Northern Territory. Learn about the Aboriginal cultures of the Bininj and Mungguy people of Kakadu.

#### DAY ONE

#### Darwin to Kakadu National Park

Begin your Kakadu adventure from Darwin. An easy three-hour drive along sealed roads. There is plenty to do and see on the way to Kakadu, so take your time to enjoy the journey. Upon arrival into Jabiru, check into your accommodation, then make your way to Ubirr. Take the walk to the top of the lookout in time to watch the sun set over the floodplains. Keep your eyes peeled for local wildlife roaming in the floodplains and learn about the rich Aboriginal culture and history of this area.

#### **DAY TWO AND THREE**

#### Kakadu National Park

Make the most of the mornings and afternoons in Kakadu, and rest during the middle of the day (by rest we mean float around in some magical waterhole or jump in a pool at one of the hotels). There are plenty of walks, wildlife to

spot and cultural experiences on offer within the Park. Stop in at the Bowali Visitor Centre, located in Jabiru, to get up-to-date information on road access and daily activities. You can choose to head to Cooinda (an hour's drive from Jabiru) where you can stay overnight and book a Yellow Water Cruise, visit the Warradian Cultural Centre and take a walk at **Burrungkuy** to explore the impressive Aboriginal rock art sites. Keep your eyes peeled for the amazing bird and wildlife that call Kakadu home and explore some of the best swimming holes such as Maguk and Jim Jim Falls. A 4WD is recommended to access some of these areas. Check the Kakadu Access Report online or visit the Bowali information centre for the latest road access information.

#### **DAY FOUR**

#### Kakadu to Darwin

Take your time returning to Darwin. Head back on the Arnhem Highway, or choose to keep travelling south on the Kakadu Highway towards Darwin via the Stuart Highway. If travelling along the Stuart Highway, you have the opportunity to check out Pine Creek, Adelaide River, Douglas Daly region and Berry Springs.

Food and drink
Purple Mango Cafe, Anbinik
Restaurant, Aurora Kakadu Lodge or

**Mercure Crocodile Hotel** all have a great menu selection

#### Accommodation

Anbinik Kakadu Resort, Aurora Kakadu Lodge, Cooinda Lodge Kakadu and Mercure Crocodile Hotel

Tours and activities
Fogg Dam Conservation Area,
Corroboree Billabong and rangerguided talks and walks and much more



Book your Kakadu National Park Pass: parksaustralia.gov.au/ kakadu/plan/passes

# Optional add-on

^~^~~~~~~~~

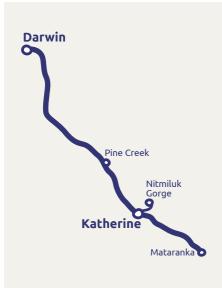
#### Aboriginal rock art

To explore more Aboriginal rock art exclusively, choose to extend your stay at Hawk Dreaming Wilderness Lodge. Comfortable tented cabins with ensuite and private decks are situated on exclusive land, only accessible through Kakadu Cultural Tours. Leave your car at the border store, just 40 minutes from Jabiru, and be transferred by 4WD vehicle on a small group tour. Explore remote rock art sites and enjoy sunset on the

Consider adding on the Katherine and Nitmiluk National Park itinerary on page 12.







Take a short trip out of Darwin to explore the spectacular Nitmiluk (Katherine) Gorge and surrounding region. With lots to do, you'll want to stay longer, as Katherine will surely steal your heart. Swim, hike, ride, see, fly and float all through the Katherine region on this short drive itinerary.

#### DAY ONE

#### Darwin to Katherine

Katherine is an easy three-hour drive from Darwin – straight down the Stuart Highway. Make the most of the journey by stopping off to explore Adelaide River War Cemetery, and the remains of military airstrips from WWII along the way. There is great food and coffee at the Lazy Lizard, and drop into visit Pine Creek to see if you can spot a Hooded Parrot or to just explore the history of the town and area.

Upon arrival into Katherine, make your way to your accommodation, and then head straight to **Katherine Hot Springs**. A perfect introduction to Katherine, the hot springs are surrounded by a beautiful picnic area and some short walks.

#### DAY TWO AND THREE

#### Katherine region and Nitmiluk National Park

For the next two days you'll be able to explore all that this beautiful region has

on offer. Head to Nitmiluk National Park for the day.

We recommend doing the Baruwei Loop Walk, which takes you to the top of Nitmiluk Gorge and gives you magnificent views over the Katherine River and 17 Mile Valley. For a thrilling way to see the gorge, take a helicopter scenic flight, float down the river on a cruise or hire a canoe. There are many optional experiences to choose from at the Nitmiluk Visitor Information Centre, so be sure to pop in to plan your day.

For the avid bushwalker or the hiker at heart, there are loads of tracks on offer that range from easy to difficult. For those who prefer to cast a line, this is your chance to catch an infamous Barramundi! If birdwatching is more your thing, make sure you keep your eyes peeled for the rare Gouldian Finch, fairly common to spot in this area.

You can also experience a taste of local life at **Katherine Outback Experience**, home to a live show fitted out with guitars, dogs, horses, buffalo and more!

#### **DAY FOUR**

#### Katherine to Darwin

Just because it's the last day, doesn't mean this is the end of your Katherine road trip. Depart Katherine and head north back to Darwin making a stop at **Leliyn (Edith Falls)** for a dip and to explore. For a moderately challenging walk, take the 2.6km Leliyn Trail which will take you to the upper pool of Leliyn Falls – well worth the effort! At the base of the falls there are great picnic facilities, plus a café for your convenience. Spend a couple of hours here before heading back to Darwin.

#### Food and drink

Black Russian Caravan Bar, Finch Café, Maidens Lane, Lazy Lizard, Peakabrew, Pop Rocket Café

Accommodation

Nitmiluk Caravan Park, Knotts Crossing Resort, Katherine Holiday Park

Tours and activities Katherine scenic flights, Cutta Cutta Caves, Top Didj Cultural Experience, Pine Creek Railway district, Adelaide River War Cemetery

# Optional add-on

Mataranka Thermal Pools and Bitter Springs

For more rejuvenating plunge pool experiences, head south to the Mataranka Thermal Pools, just a quick hour's drive south. This is an awesome little stopover that's perfect for everyone. Float in the clear sandy bottomed thermal pools and enjoy the serenity of the area.

Consider adding on the **Kakadu National Park itinerary** on page 10.



Book your Nitmiluk National Park Pass: nt.gov.au/parks











West MacDonnell Ranges Hermannsburg







\* Refer to page 2 for details

Alice Springs is just as far away from any beach, as it is close... or so they say. Here we do 'beaches' Red Centre style. Alice Springs will surprise and delight vou with lots of activities right at your doorstep. Think swimming holes, awesome rocky landscapes, amazing wildlife and great foodie hang outs. Consider timing your visit with one of the

Alice

quirky festivals like the Beanie Festival or the Henley on Todd Regatta - you definitely won't regret it!

#### **DAY ONE**

#### **Alice Springs**

Once you arrive in Alice, hire a car and head straight out to Simpsons Gap. Catch the sun going down and be in awe of the changing colours of the rocks. The easy walk to Simpsons Gap is a pleasant one. Keep your eyes out for the local wildlife hanging out on the rock ledges.

#### **DAY TWO AND THREE**

#### Alice Springs and West MacDonnell Ranges

The next couple of days are yours to explore in and around Alice Springs. There are plenty of places that are within an easy drive distance. We highly recommend you explore the West MacDonnell Ranges and all the waterholes in between. Our favourites include, Ormiston Gorge and Ellery Creek Big Hole. Venture further and you'll be rewarded with cool waters at Redbank Gorge.

Alice Springs has attractions suitable for everyone. Check out the Royal Flying Doctors Service, the Desert Park, School of the Air and the Araluen Cultural Precinct.

You could also choose to drive out to the **Hermannsburg Precinct**, just 150km on, and travel back via the loop to Alice Springs. Discover the history behind this settlement and the importance that it still holds today.

#### **DAY FOUR**

#### **Alice Springs**

You can't visit Alice without an early morning hot air balloon experience. With the beautiful clear blue skies, red desert for days, and amazing views, the best way to see Alice and surrounds is from the peaceful floating sensation of a hot air balloon.

#### Food and drink

Casa Nostra, The Goods Coffee Shop, The Locals, Hanuman, Monty's, Epilogue, Page 27, The Bakery

#### Accommodation

Alice Springs has a large range of accommodation to suit all types of travellers.

#### **Tours and Activities**

Anzac Hill lookout, Earth Sanctuary Astronomy Tours, Nocturnal Tour at the Desert Park, Olive Pink Botanic Gardens, Reptile Centre, Telegraph Station



Book your Tjoritja/ West MacDonnell National Park Pass: nt.gov.au/parks

# **Optional** add-on

#### Larapinta Trail


Test your walking fitness by experiencing the Larapinta Trail on a tour. Led by professionals, you will explore some of the 'back tracks' of Alice Springs and some secret waterholes. Enjoy staying in permanent camp sites, hot showers, and hearty meals every night on this journey in the outback.

Try adding on the **Uluru and** Kings Canyon highlights itinerary on page 16.



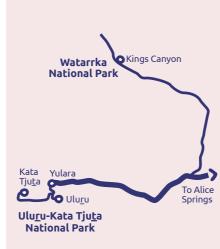












Strapped for time, but still want to see Australia's icons? Fly directly into Uluru and spend two nights here and one night at Kings Canyon. The drive is easily done, all on sealed roads. It's a jam-packed adventure, and one you'll never forget.

#### **DAY ONE**

#### Uluru-Kata Tjuta National Park

Upon arriving into Uluru, check into your accommodation and drive to the Uluru-Kata Tjuta National Park to witness Uluru up close. Take the short Mala Walk, and visit the Cultural Centre, before making your way to the Uluru Car Sunset Viewing Area for the best sunset views in Australia!

#### **DAY TWO**

#### Kings Canyon and Watarrka National Park

Today take the drive to **Kings Canyon in Watarrka National Park**. Upon arrival,
stop by Karrke Aboriginal Cultural
Experience & Tours to partake in a great
introductory tour to the rich culture
of the region. Take a scenic helicopter
flight over Kings Canyon to get the best
view of the landscape. Enjoy sunset from
your resort. There's something about
an outback desert sunset that just takes
your breath away.

#### **DAY THREE**

# Kings Canyon Rim Walk and return to Uluru

Field of Light Star Pass, Ulu<u>r</u>u-Kata Tju<u>t</u>a National Park.

This morning, rise early and head to Kings Canyon to do the complete Rim Walk. This should take you approximately three to four hours, depending on how long you wish to spend walking around the rim. It really is spectacular, however, it does give your legs a work out. Make sure you have an early start and aim to finish before 10am to avoid the heat of the day. Take lots of water and sun protection.

Drive back to Uluru today, stopping off at Curtin Springs for a break. This evening, take a tour of the Field of Light, a remarkable solar light installation designed by the internationally acclaimed artist Bruce Munro. The Sounds of Silence dinner is also well worth it, and you can even combine the two experiences. You can even enjoy the Sounds of Silence dinner this evening as a combined tour, which is definitely worth it!

#### **DAY FOUR**

#### Kata Tju<u>t</u>a

Rise early to view the magnificent sunrise from the **Kata Tjuta** viewing platform. This spectacle gives you the best view of the domes which light up as the sun rises. You will have time to do the Walpa Gorge Walk (2.6km), where you can walk between the domes and see them up close.

#### Food and drink

Ayers Rock Resort has a range of restaurants and bars. Kings Creek Station, Kings Canyon resort, Curtin Springs.

Accommodation Ayers Rock Resort, Kings Creek Station, Kings Canyon Resort

Tours and activities
Field of Light, Uluru Cultural Centre,
Maruku Arts Uluru, Outback Cycling
bike hire, Under a Desert Moon, Karrke
Aboriginal Cultural Experience & Tour

# Optional add-on

#### Kings Canyon Resort

You can choose to do a prepackaged tour on the 'Uluru to Kings Canyon overnight delight' which includes return flights from Uluru to Kings Canyon, land transfers, Karrke Aboriginal Cultural Tour & Experience, guided Rim Walk and some meals.

Or add on the **Alice Springs explorer** itinerary on page 14.



Book your Ulu<u>r</u>u Kata Tju<u>t</u>a National Park Pass: parksaustralia.gov.au/ uluru/plan/passes











This is one of the best and most jam-packed iconic Aussie drives! Follow the Red Centre Way throughout Central Australia and visit the highlights while uncovering much more than the icons. You can do this trip as a loop, or simply take a one way journey to Uluru from Alice Springs or viceversa. As a loop, the Mereenie adds a sense of adventure, but only if you have a 4WD.

#### **DAY ONE**

# Alice Springs to West MacDonnell Ranges

Start the Red Centre Way by driving west through the West MacDonnell National Park to witness a spectacular stretch of natural formations including chasms, gorges and desert waterholes. Explore Simpsons Gap, Standley Chasm, Ellery Creek and Ormiston Gorge just to name a few. Splash, hike or sit back in awe of the landscape – it's truly spectacular!

#### DAY TWO

#### Alice Springs to Kings Canyon

If you are travelling by 4WD on the Mereenie Loop, continue on from the West Macdonnell Ranges until you come across the ancient impact crater called Gosse Bluff. Hike to the top where you can get spectacular views of the ridges made from the meteorite. Continue driving along the Meerenie Loop until you reach Kings Canyon (4WD only).

If commencing from Alice Springs with a 2WD, drive straight out to Kings Canyon via the Stuart and Lasseter Highways.

#### **DAY THREE**

#### **Explore Kings Canyon**

Wake up early to explore the grand beauty of Watarrka National Park. The Kings Canyon Rim Walk is a three hour hike across 100m-high sandstone walls and ancient palm-filled crevices with stunning views of the arid surrounds. For those looking for a more relaxed option, the Kings Creek Walk provides equally breathtaking views from the canyon floor.

#### **DAY FOUR**

#### Kings Canyon to Ulu<u>r</u>u

Leave the canyon and follow Luritja Road and Lasseter Highway to Uluru-Kata Tjuta National Park. Along the way you will pass Mt Conner, commonly known as 'Fooluru', as it's often mistaken for Uluru. Do the unexpected and view the Lake Amadeus salt plains near the Mt Conner look out.

Stop off at Curtin Springs for a refreshing drink and a bite to eat. Once you arrive at Uluru, settle into your accommodation and then head out to one of the viewing platforms to witness the rock change colour at sunset.

#### **DAY FIVE**

#### Ulu<u>r</u>u and Kata Tju<u>t</u>a

See the icons at sunrise, sunset, on a camel or by bicycle. Listen to the local Anangu people as they tell their stories of the Dreamtime. Explore Kata Tjuta on the Valley of the Winds Walk and take in Uluru up-close on the Base Walk. Take your time exploring these icons of Australia's Outback.

You can chose to end your journey in Uluru, or return back to Alice Springs. A direct drive back to Alice Springs will take approximately five hours.

Food and drink:
Erldunda Roadhouse (via sealed road),
Curtin Springs, Ayers Rock Resort,
Kings Creek Station,
Kings Canyon Resort

Accommodation: Curtin Springs, Kings Creek Station,

Kings Canyon Resort, Ayers Rock Resort, Longitude 131°

Tours and activities:
West MacDonnell Ranges, detour
to Hermannsburg, Finke River
Adventures, free ranger guided
activities, helicopter flights over Kings
Canyon and Uluru, quad bike tours at
Kings Creek Station.



Book your Tjoritja/West MacDonnell National and Watarrka National Park Passes: nt.gov.au/parks

Book your Ulu<u>r</u>u Kata Tju<u>t</u>a National Park Pass: parksaustralia.gov. au/uluru/plan/passes



\*You will need a permit to travel the Mereenie Loop. discovercentralaustralia. com/visitor-information/ driving-permits





you ache to see the real outback of Australia, the Northern Territory has some great places for the perfect road trip getaway. Some road journeys require a 4WD and some can be driven in a regular vehicle making it more accessible to everyone. Check out these extended road Top End and Red Centre.





If time is a blessing, and journeys throughout the











### The Gulf and Victoria River region Savannah Way



**START** NT/QLD Border

Border

WA/NT

**END** 

\*Full route on the Savannah Way is from Cairns to Broome or vice-versa.



### Kakadu and Katherine Nature's Way



START **END** Darwin Darwin




### Katherine and **Arnhem Land Arnhem Way**



**START END** Katherine Katherine

\*If starting from Darwin add in 1-2 days. Optional route: Fly into Nhulunbuy and drive to Darwin.





Alice Springs, Tennant Creek and Katherine regions Binns Track (4WD)



**START END** Timber Mt Dare (SA border) Creek





**Alice Springs** to Darwin **Explorers Way** 



**END** Darwin/ Fogg Dam Conservation Reserve.

\*Optional to do the full route from



**START** Alice Springs/ Darwin









Timber

Creek

Keep River

National

Katherine

Roadhouse

Savannah Wa

The Savannah Way travels all the way east to west from Cairns in Queensland\* to Broome in Western Australia or vice-versa.

The Savannah Way offers something for everyone, from picturesque escarpments, huge river systems, waterfalls and some real life 'Aussie outback' experiences. Depending on your vehicle (off-road vs standard), you can choose your own route, but the best part of the Savannah Way is of course in the NT.

\*Make sure to check road conditions before travelling from OLD. The National Highway 1 to Borroloola is unsealed. A sealed road is available from Mount Isa to Three Ways into

Limmen National. Victoria River Borroloola. **DAY ONE AND TWO** 

#### NT/QLD border to Borroloola

Welcome to the Northern Territory! Get ready for some of the best outback experiences you've ever had on a road trip. The Savannah Way takes you off the beaten track so it's important to plan your journey before setting off.

Head to Borroloola to stock up on supplies and then head out to King Ash Bay. A fishing hub nestled alongside the McArthur River – the perfect base for some great Barramundi and blue water fishing. Before you wet a line, make sure you are registered for Million Dollar Fish.

A yearly competition, where anglers are given the opportunity to claim cash prizes when catching tagged Barra throughout the Top End. The season runs from 1 October – 31 March.

#### Optional add on experiences:

If fishing isn't for you, there are two family-owned stations to check out – Manangoora or Seven Emu Station. Seven **Emu Station** is owned by the Shadforth family who are Garawa Aboriginal people, and run tours sharing their cultural and environmental knowledge from working and living on the land. Manangoora is located 60km from Seven Emu and offers bush camps close to the river.

Both offer self-sufficient 4WDers exclusive camping spots. We recommend you phone ahead to ensure access and availability.

#### **DAY THREE AND FOUR**

#### Borroloola to Limmen National Park

It's not every day that you drive through magnificent country along the Savannah Way and as part of this journey, we highly recommend (if you have a 4WD) to explore Limmen National Park.

Limmen National Park is one of Australia's best hidden gems for camping, 4WDing, fishing and sightseeing. The national park is also known for its hiking experiences, particularly in the Southern Lost City area where you can access the seasonal swimming spot of Butterfly Falls.

There are bush camps available at Butterfly Springs, Limmen Crossing, Towns River and others depending on the season and road conditions. The Western Lost City is accessible via a 4WD track. You will need a key from the Ranger Station to unlock the gate at the start of the 28 km track.

Always remember to Be Crocwise as estuarine (saltwater) crocodiles are present in these areas. It's important to be well prepared when visiting the national park by **checking road access** before arriving and travelling with plenty of water and supplies.


#### **DAY FIVE AND SIX**


#### Limmen National Park to the Stuart Highway

**Option one:** Travel through some amazing country and head towards the Roper Highway. Please drive carefully. All roads within the national park are unsealed and can be closed due to seasonal flooding from November to May.

Option two: If you choose to take the sealed drive route, continue along the Carpentaria Hwy. Travelling through this region, make sure to explore the spectacular formations Caranbirini Conservation Reserve. Next stop, head to the iconic Daly Waters Pub located along the Stuart Highway. It has both private rooms and campsites for travellers to book. Wander inside the pub to grab a meal and check out the remarkable collection of mementos left by visitors over the years.











#### **DAY SEVEN AND EIGHT**

#### To Katherine region

Whether you are coming into Mataranka from Daly Waters along the Stuart Highway or Limmen National Park along the Roper Highway, the area around Elsey National Park is an idyllic place to stop off at. Check out both the Mataranka and Bitter Springs thermal pools.

Welcome to Katherine – known as the central hub of the Savannah Way. It may be a welcome break from some hard 4WDing for a few days. Set up camp at one of the local caravan parks around the town, or at **Nitmiluk National Park** – just 30 minutes from town. Katherine gives you a welcome opportunity to stock up on supplies, with all the essential services available. With so much to see and do in the area, you may wish to extend your time here.

In Katherine must-see destinations include the Katherine Hot Springs, Nitmiluk National Park, and Leliyn/Edith Falls. Activities to include are Top Didj Cultural Experience and Art Gallery, Katherine Outback Experience, Cutta Cutta Cayes. cruise down Nitmiluk

**Gorge**, take a scenic helicopter flight and much more.

#### Food and drink

Finch Café, Nitmiluk Café, Pop Rocket Café

#### Accommodation

Nitmiluk Caravan Park, Katherine Holiday Park

#### Tours and activities

Top Didj Cultural Experience, Katherine Outback Experience, Nabilil Dreaming Sunset Dinner Cruise.

#### **DAY NINE AND TEN**

#### Katherine to Timber Creek

If hiking is your thing, then a visit to

Judbarra National Park is a must – the
second largest National Park in the NT
(outside of Kakadu). From Katherine it's
an easy drive along the Victoria Highway.
There are plenty of options for camping
throughout this region and lots of places
to try out your 4WDing skills. Ensure you
are adequately prepared and equipped
before attempting any of these 4WD
tracks. Please refer to the 4WD track
Judbarra/Gregory National Park fact

**sheet** found on the NT Parks and Wildlife website.

The Bullita Stock Route is high on the recommendations – the track is tough but well worth it.

#### Giwining/Flora River Nature Park is a

little more 2WD friendly with some great fishing opportunities, generous camping facilities and bush walks.

#### **DAY ELEVEN**

#### Timber Creek and Judbarra/ Gregory National Park

As you head further west in this great part of the country, you will begin to see the landscape clearly change. This region is full of surprises, and the small town of **Timber Creek** is no exception. There are some great spots to launch a boat, cruise around, take a few walks or just sit back and enjoy your natural surroundings. Swing in to spots like Big Horse Creek Campground, with a boat ramp, toilet facilities and plenty of space to set up for the night. Or head in to Timber Creek and stay at one of the local caravan parks.

While you're in the area make sure you visit **Gregory's Tree**, an important Aboriginal sacred site and registered heritage site. Drive to Nackeroo Lookout for breathtaking views of the area. If fishing is your thing – this is the perfect place to throw in a line. Remember to Be Crocwise.

#### Food and drink

Timber Creek, Victoria River Roadhouse

#### Accommodation

NT Parks campgrounds, Timber Creek, Giwining/Flora River Nature Park

#### Tours and activities

Fishing, **birdwatching**, bushwalking, Aboriginal Rock Art, **Gregory's Tree**, Old Victoria River Crossing

#### **DAY TWELVE AND THIRTEEN**

#### Keep River National Park

One of the most underrated National Parks within the NT borders, **Keep River National Park** is definitely a place you will want to spend some time in. There are plenty of opportunities for bush walking, exploring Aboriginal rock art sites and the best part is some of the

Park is accessible by all vehicle types.
Choose to camp at either Goorrandalng or Jarnem. The camping facilities are comparable at both locations, so make sure you are well equipped and enjoy the solitude and bliss of the area for a few days. The landforms in this national park are comparable to other landmarks around Australia, and you will even be able to discover some Aboriginal rock art up close. Make sure you check out the Keep River National Park fact sheet for more information or pop in and chat to the local ranger – they'll be sure to provide the best advice.

#### DAY FOURTEEN

# Keep River National Park to WA/NT border

Before you leave the beautiful Territory, remember WA have some strict quarantine guidelines.



# Optional add-on

**Bullo River Station** 

Consider a stopover at **Bullo River Station**. A working cattle station that invites people to see what life is really like working off the land. Bullo River will exceed all expectations and you will be spoilt with unique and authentic experiences. There are remote waterholes, helicopter scenic flights, private picnic spots and much more.



choose a slight detour and visit **Litchfield National Park** (2.5 hour's drive).

Litchfield National Park is renowned for its accessible, unspoiled wilderness of monsoon rainforests and waterfalls that flow year-round. Check out the **Litchfield Drive itinerary** on page 8 for more information.

#### Food and drink

Finch Café, Nitmiluk Café, Pop Rocket Café, **Maidens Lane**, **Adelaide River 303 Bar**, **Berry Springs Tavern** 

#### Accommodation

Knotts Crossing Resort, Nitmiluk Caravan Park, Katherine Holiday Park

#### Tours and activities

Top Didj Cultural Experience, Katherine Outback Experience, Nabilil Dreaming Sunset Dinner Cruise, Pine Creek Water Gardens, Leliyn (Edith Falls), Umbrawarra Gorge Nature Park



Book your Kakadu
National Park Pass:
parksaustralia.gov.au/
kakadu/plan/passes





#### **DAY ONE**

#### Darwin to Kakadu on the Arnhem Highway

The rare and unspoilt beauty of Kakadu National Park is only a three-hour drive from Darwin. On your way to the Park along the Arnhem Highway, there are several opportunities to see wildlife. Stop at Corroboree Billabong for a **boat cruise** or try an **airboat safari** experience through the Mary River system for the ultimate way to spot everything from native birds to saltwater crocodiles sunbaking along the banks, known as 'salties' in the Top End.

#### **DAY TWO TO FOUR**

#### Kakadu National Park

Kakadu is a World Heritage-listed site and Australia's largest national park. Walk through ancient Aboriginal rock art galleries or join a guided tour to go further afield. Take in the stunning views of the wetlands from above at **Ubirr lookout** – visiting at sunset is sure to be a showstopper.

Take a walk at **Burrungkuy** (Nourlangie) to explore impressive Aboriginal rock

art and learn about the history of the ancient gallery. Visit the Bowali Visitor Centre and the Warradjan Cultural Centre for a great introduction to the Park to learn about the traditional owners of the area. Cruise the famous Yellow Water Billabong. Explore some of the best swimming holes in the Territory including Maguk, Gunlom and Jim Jim Falls. A 4WD is recommended to access some of these areas – check road conditions at the Bowali Visitor Centre for up-to-date road access information.

#### Food and drink

Corroboree Park Tavern, Aurora Kakadu Lodge, Escarpment Restaurant (Crocodile Hotel), Anbinik Thai Restaurant, Cooinda Lodge Bar and Bistro

#### Accommodation

Mercure Kakadu Crocodile Hotel, Kakadu Lodge, Anbinik Kakadu Resort, Aurora Kakadu, Cooinda Lodge Kakadu

#### Tours and activities

Fogg Dam, Spectacular Jumping Crocodile Cruise, Helicopter or scenic flight over Jim Jim and Twin Falls, Rangerguided talks and walks, Guluyambi Cruise, Arnhem Land day tour

# DAY FIVE TO SEVEN

#### Kakadu to Katherine via the Kakadu Highway

Head south along the Kakadu Highway towards **Katherine**. There are plenty of caravan parks, national parks, or accommodation options to choose from in the region, making it the perfect spot to base yourself while you explore the area. Take a refreshing dip in the Katherine Hot Springs - a series of clear pools fed by a natural thermal spring located on the banks of the Katherine River. Don't miss out on Nitmiluk Gorge, where you can either cruise or canoe, or just enjoy some of the bush walking tracks in the Park. Travel further south for just over an hour to check out the clear warm pools of Mataranka and **Bitter Springs** in Elsey National Park.

#### **DAY EIGHT**

#### Katherine to Darwin


Head back to Darwin along the Stuart Highway – roughly a three-hour drive. If you leave early enough, stop in at **Leliyn** (**Edith Falls**) for a quick swim in the cool waters (one hour from Katherine) or

# Optional add-on

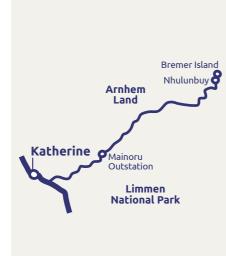
#### Umbrawarra Gorge

The turn off to Umbrawarra is between Pine Creek and Katherine off the Stuart Highway. Please ensure you check the road conditions prior as it may not be during certain times of the year. There is a small campsite with a composting toilet, and you may have small cooking fires here. The campground is not far from the gorge entrance, and there is a 1km walk along a creek which leads to the gorge. You can do some extra swimming and rock hopping through the gorge to access some more beautiful and private swimming spots, well worth the extra effort if you are

For a drive that highlights the best of the Top End, look no further than this road trip. In just over a week you can have an amazing adventure that links Darwin, Australia's vibrant tropical capital city, with the ancient cultural and natural wonders of Kakadu and Nitmiluk National Parks and the Daly River region. This easy drive is completely on sealed roads, with the option for some off-road exploring for those with a 4WD.







Considered one of Australia's last unspoilt areas, Arnhem Land is just waiting for you to discover. The Central Arnhem Road starts 50km south of Katherine and finishes in Nhulunbuy on the Gove Peninsula. This route will take you on an adventure through open savannah woodlands as you cross creeks and spot a variety of wildlife. Please note that when travelling to Arnhem Land you will require entry permits in advance. Contact: Tourism East Arnhem via www.eastarnhemland.com.au or call 1800 512 460.

#### DAY ONE

#### Katherine to Mainoru Outstation

Start in **Katherine** (3 hours' drive south from Darwin).

Begin your journey in the township of Katherine, where the outback meets the tropics. For inspiration on what to do in the Katherine region, check out the **Kakadu and Katherine** itinerary on page 28. Make sure you are well equipped with enough food, water and fuel.

The first leg of your drive will take you south of Katherine towards Mataranka, before turning off onto the Central Arnhem Highway. Travelling just over 250km today on mostly unsealed road, this route is off-the-beaten-path. Take the driving easy and consider breaking your journey with stop offs at either the friendly community of Barunga (home of the Barunga Festival) or Beswick where you can browse local arts and crafts at Djilpin Arts. We suggest you contact well ahead to check opening hours. Take an overnight break at Mainoru Outstation.

#### **DAY TWO**

#### Mainoru Outstation to Nhulunbuy

The Arnhem Highway continues for another 480km (unsealed) where you will reach the main town of East Arnhem Land, Nhulunbuy (also known as Gove). The road may be unpredictable, so ensure you take your time, be prepared and most of all, appreciate the remoteness of the land you are discovering.

When you arrive in **Nhulunbuy**, reward yourself with a sunset drink at the Gove Boat Club and take in a famous Top End sunset.

#### **DAY THREE AND FOUR**

#### Nhulunbuy and surrounds

For the next two days, enjoy the remarkable natural surroundings of East Arnhem Land. Stop off at Yirrkala to visit the **Buku-Larrnggay Mulka Art Centre** (15-minute drive off the Central Arnhem Road). This art centre is worth the short detour; here you can view authentic pieces of art and craft created by local Aboriginal artists.

With Nhulunbuy as your base camp, set out and uncover iconic landscapes at one of the Dhimurru Recreation Areas. Choose from a wide range of settings; from sandy white beaches and rugged coastlines to open forests and shaded inland waterways, all located just one to two hours from Nhulunbuy. Pack a picnic and head out for the perfect day trip exploring Arnhem Land. Visit **Dhimurru** Aboriginal Corporation website for more information and to apply for permits.

#### **DAY FIVE AND SIX**

#### Bremer Island

Leave the car for a couple of days in Nhulunbuy and escape to an island. Make your way to Bremer Island via a leisurely one-hour boat ride, or a 10-minute charter flight. Arrive at **Banubanu Wilderness Retreat** on Bremer Island, an eco-escape paradise in the Northern Territory. Take this opportunity to relax, recharge your batteries and live the island lifestyle for a few days. Take part in guided walks, spearfishing, turtle watching or just chill out on the pristine white beach.

#### **DAY SEVEN**

#### **Nhulunbuy**

Take a day to recoup from your island escape. Get the car fuelled and packed up ready for the road trip back to Katherine.

Once you reach the Stuart Highway, you may choose to either head north towards Katherine and Darwin or south towards Daly Waters and the Red Centre. If you are really loving this untouched landscape, why not head along the **Savannah Way?** Travel east to explore **Limmen National Park**, or west towards the spectacular Victoria River region. Whichever direction you go, the NT won't disappoint.

#### Food and drink

Mainoru Outstation store (make sure you get extra supplies – fuel, food and water),
Gove Boat Club, Walkabout Lodge

#### Accommodation

Mainoru Outstation, Walkabout Lodge, Gove Boat Club, Gove Peninsula Motel, deluxe (glamping) beach front accommodation on Bremer Island

#### Tours and activities

Djilpin Arts Centre, nature walks around the Mainoru Outstation, Giddy River, Buffalo Creek, Little Bondi (apply for permits through **Dhimurru Aboriginal Corporation**). Beach combing, relaxing, turtle spotting, fishing, and Aboriginal cultural tours on Bremer Island.



\*You will need a permit to travel into Arnhem Land. eastarnhemland.com.au/ plan/access-permits

# Optional add-on

#### Bremer Island to Nhulunbuy

With so much to see and do why not stay for an extra day and have a blue water **fishing experience** with one of the charters available. If fishing isn't your thing then charter a scenic flight to witness this amazing part of the world from the sky.







The Binns Track is an epic four-wheel drive adventure that takes you through spectacular scenery allowing you to explore some of the lesser-known sights of Central Australia and the grandeur of big rivers in the northern parts of the NT. Remember to take your own camping gear.

#### **DAY ONE AND TWO**

#### Mt Dare to Alice Springs

Starting from the SA/NT border up to Timber Creek, the Binns Track was created to allow tourists to explore regions of the NT that were bursting with colours, native wildlife and mighty rock formations.

Set off on the Old Andado Track to Alice Springs. Flanking the western fringe of the Simpson Desert, the track passes sand ridges 5-8m high and meanders through the Finke River flood-out. Enjoy a picnic lunch at Molly Clark's Old Andado Homestead and unwind in its old-world charm. Take a night or two to enjoy **Alice Springs**.

#### DAY THREE AND FOUR

#### Alice Springs to Gemtree

Continue on to Ruby Gap Nature Park (4WD access only) and keep a lookout for native birds and wildlife along the river bed. If you wish to stay the night, set up your campsite along the river bed. Follow the Pinnacles Track to Gemtree on the Plenty Highway, through the breathtaking scenery of the rugged Harts Ranges. Camp overnight at a

powered or unpowered caravan and camping site, or in a cabin. Try your luck fossicking for semi-precious stones such as zircons and red garnets.

#### Food and drink

There is a large selection of restaurants and cafes to choose from in Alice Springs.

#### Accommodation

There is a variety of accommodation options in and around Alice Springs to suit all types of travellers.

Tours and activities

Hot air ballooning, camel ride, Alice
Springs Desert Park, Gemtree Tours

#### **DAY FIVE AND SIX**

#### Gemtree to Tennant Creek

# Continue on to lytwelepenty/ Davenport Ranges National Park.

Embrace the serenity or jump in and cool down in the water. Travelling from the Ranges to Tennant Creek, take a short detour to **Karlu Karlu** which is home to the massive granite boulders and a must do on your Binns Track itinerary. Walk amongst these ancient boulders that stand up to 6m high. Best to visit at sunrise or sunset when they glow red and change colour. Be sure to bring your camera for this truly beautiful sight.

#### **DAY SEVEN AND EIGHT**

#### Tennant Creek to Dunmarra

Stopover in Tennant Creek to explore its many fascinating historical attractions such as the Battery Hill Mining Centre, the Telegraph Station and Lake Mary Ann. Continue north driving past expansive cattle stations and limestone landscapes. Soak up the history of the Frews Ponds Overland Telegraph Line Memorial Reserve. Created as a tribute to Sir Charles Todd, this heritage attraction pays homage to the building of the Overland Telegraph Station.

#### Food and drink

Dunmarra Wayside Inn, Memorial Club, Timber Creek hotel

#### Accommodation

Tennant Creek Caravan Park,

Dunmarra Wayside Inn, Timber Creek

#### Tours and activities

Walk to view the 52 original Oppenhiemer poles from the telegraph line, **Nyinkka Nyunyu Art and Culture Centre** 



Book your NT Parks Passes: nt.gov.au/parks

#### DAY NINE AND TEN

#### **Dunmarra to Timber Creek**

You'll drive along an unsealed road passing through Bullita Homestead (also a great place to set up camp). Explore the houses and original timber stockyards of the region's pioneers. Continuing along the track, you'll pass interesting rock formations along Limestone Creek and then arrive at your final destination, **Timber Creek**. Here you can catch a glimpse of the early life in the NT at the Police Station Precinct.

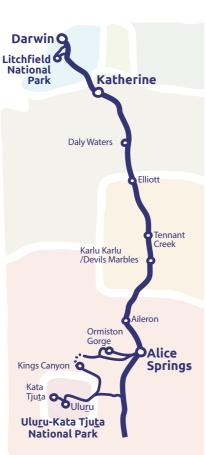
# Optional add-on

#### **West MacDonnell Ranges**

Spend a few extra days and check out the gorges, waterholes and world-class hiking trails in the West MacDonnell Ranges west of Alice Springs.







One of the great Australian road trips is without a doubt from Adelaide to Darwin, along the Explorers Way. Passing some of Australia's favourite natural icons. including Uluru and Kata Tjuta, Watarrka National Park/Kings Canyon, MacDonnell Ranges, Karlu Karlu/Devils Marbles, Nitmiluk National Park and Litchfield National Park. The journey follows the famous explorer, John McDouall Stuart, who was the first European to successfully cross Australia south to north and establish a route to the coastal region of the Northern Territory.

#### Travelling from South Australia

Spend the first five days travelling through outback South Australia, stopping in at some of the small coastal towns. Take in the southern and central Flinders Ranges and make sure you stay overnight at Coober Pedy.

#### DAY ONE AND TWO

#### Uluru-Kata Tjuta National Park

Once you drive across the Northern Territory border, make a beeline for Australia's ultimate icons. Discover the beauty of **Uluru** and **Kata Tjuta** – this desert region is blessed with natural wonders, world-class dining experiences and ancient Aboriginal culture.

There's an abundance of things to see and do within the Park. Stop in at the Cultural Centre to learn about the significance of the area to the local Anangu people – the traditional custodians of Uluru and Kata Tjuta.

Sunrise and sunset are the best times to admire the incredible scenes of the outback. Remember to take some chairs and 'sunset refreshments' so you can really make the most of this special moment on your Explorers Way journey.

Take a walk or ride around Uluru, follow the Walpa Gorge Walk (2.6km return) to admire the shapes of the domes of Kata Tjuta, and keep your eyes peeled for wildlife in the desert.

#### Accommodation

**Ayers Rock Resort** offers a range of accommodation options from camping to four-star apartments or stay in luxury at **Longitude 131°** 

#### **DAY THREE**

#### Uluru to Kings Canyon

Leave Uluru-Kata Tjuta National Park and drive 300km back along the Lasseter Highway and Luritja Highway to reach Watarrka National Park/Kings Canyon. This majestic destination features 100 metre-high sandstone walls, walking trails and views that will leave you speechless.

#### **DAY FOUR**

#### Kings Canyon/Watarrka National Park

For an unforgettable view of Kings Canyon, rise before dawn and follow the 6km trail along the Kings Canyon Rim Walk. There are other smaller walks on offer so make the most of your time here and explore as much as possible.

#### Food and drink

Aninti Café at the Uluru-Kata Tjura Cultural Centre, Yulara town square offers a café, Asian restaurant and a supermarket to stock up on all your needs, Curtin Springs Station, Kings Canyon Resort and Kings Creek Station,

#### Accommodation


Under a Desert Moon

Ayers Rock Resort, Kings Canyon Resort, Kings Creek Station


#### Tours and activities

Free ranger-guided activities, Ulu<u>r</u>u Camel Tours, Maruku Arts, Curtin Springs walks, Kings Canyon scenic helicopter tours, Karrke Aboriginal Cultural Experience & Tours















#### **DAY FIVE**

#### Kings Canyon to Alice Springs

Once you get back on the road, head to the NT's second largest town, Alice Springs. If travelling by four-wheel drive, take the Mereenie Loop, or travel along the sealed Luritja and Lasseter Highways, before turning north onto the Stuart Highway towards Alice Springs.

#### **DAY SIX**

#### West MacDonnell Ranges

The West MacDonnell Ranges are an easy day trip from Alice Springs along a sealed road. There are many stops along the way to enjoy. Walk along the trail at Simpsons Gap or stand between the sheer walls of Standley Chasm. To cool off why not enjoy a swim at Ellery Creek Big Hole, Ormiston Gorge or Redbank Gorge.

#### **DAY SEVEN**

#### Alice Springs to Tennant Creek

On your journey from Alice Springs to Tennant Creek, take the time to stop at Karlu Karlu/Devils Marbles, a sacred site to the Warumungu people. These massive ancient granite boulders are strewn across a wide shallow valley, and continue to crack and change.

#### **DAY EIGHT**

#### **Tennant Creek to Daly Waters**

As you travel further north, you will notice how the environment around you is changing. The **Daly Waters Historic Pub** is a popular place to stay overnight that offers backpacker, hotel or cabin rooms. The pub and grounds are crammed with memorabilia revealing the pub's colourful history and those who have passed through its doors. Set up camp for the night and make the most of this notoriously characteristic pub.

Food and drink Sporties Steak and Grill, Mataranka Homestead, Daly Waters Historic Pub

Accommodation:

Tennant Creek Caravan Park, Eldorado Motor Inn, Katherine Holiday Park, Manbullo Homestead Caravan Park, Shady Lane Tourist Park Tours and activities
Nyinkka Nyunyu Art and Culture Centre,
Daly Waters Historic Pub, Tennant
Creek Telegraph Station, Tingkkarli/
Lake Mary Ann, Godinymayin Yijard
Rivers Arts and Culture Centre,
canoeing in Nitmiluk Gorge, Nitmiluk

#### DAY NINE

Gorge scenic flight

#### Daly Waters to Katherine

As you make your way towards Katherine, take a break from driving and enjoy a rejuvenating swim in the **Mataranka**Thermal Pool. Fed by spring water in the Daly and Georgina basins, it is surrounded by a palm forest and its waters are a constant 34 degrees celsius.

Katherine is the NT's fourth largest town, and a perfect base to check out the nearby gorge country. Why not explore the vast Nitmiluk National Park's thirteen gorges via a helicopter joy flight, canoe or join a guided boat cruise. For more information about what to do around this area see the **Kakadu and Katherine Nature's Way** itinerary **on page 28.** 

#### **DAY TEN**

#### Katherine and surrounds

Nabilil Dreaming Sunset Cruise, Nitmiluk Gorge, Nitmiluk National Park.

Spend the day in Katherine and take in the beautiful surroundings of Nitmiluk (Katherine) Gorge with plenty of activities on offer; visit the hot springs within the township of Katherine and take the option of squeezing in a visit to **Leliyn** (Edith Falls).

#### **DAY ELEVEN**

#### Katherine to Litchfield

Litchfield National Park is only a 90-minute drive from Darwin. Its unspoilt beauty makes the natural water playground a popular spot with day trippers who come from the city for a dip at Florence Falls, Buley Rockhole and Wangi Falls. Walking tracks, camping facilities and 2WD and 4WD accessible tracks means there is an adventure to suit everyone. For more information check out the **Litchfield itinerary** on page 8.

Food and drink Finch Café, Nitmiluk Café, Pop Rocket Café, Lazy Lizard

Accommodation Nitmiluk Caravan Park, Knotts Crossing Resort, Katherine Holiday Park, Litchfield Safari Camp

Tours and activities Katherine scenic flights, Cutta Cutta Caves, Top Didj Cultural Experience, Litchfield National Park, Helicopter Flights

#### **DAY TWELVE**

#### Litchfield to Darwin

You have made it! You are officially an 'explorer'. Take your first glimpse of the Timor Sea as you come into **Darwin**, Australia's northern-most capital city. You will find yourself in a contemporary multicultural metropolis of open-air markets, festivals, Asian influenced cuisine, and an outdoor lifestyle.

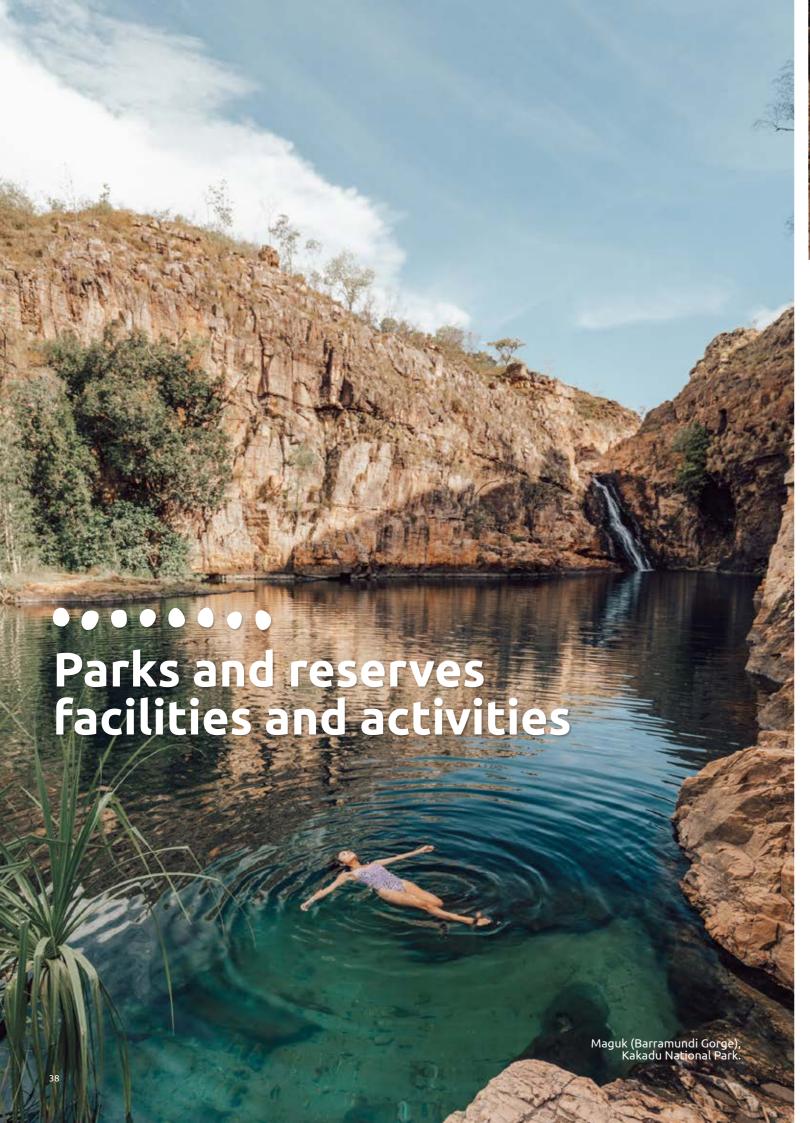
# Optional add-on

#### Extra nights

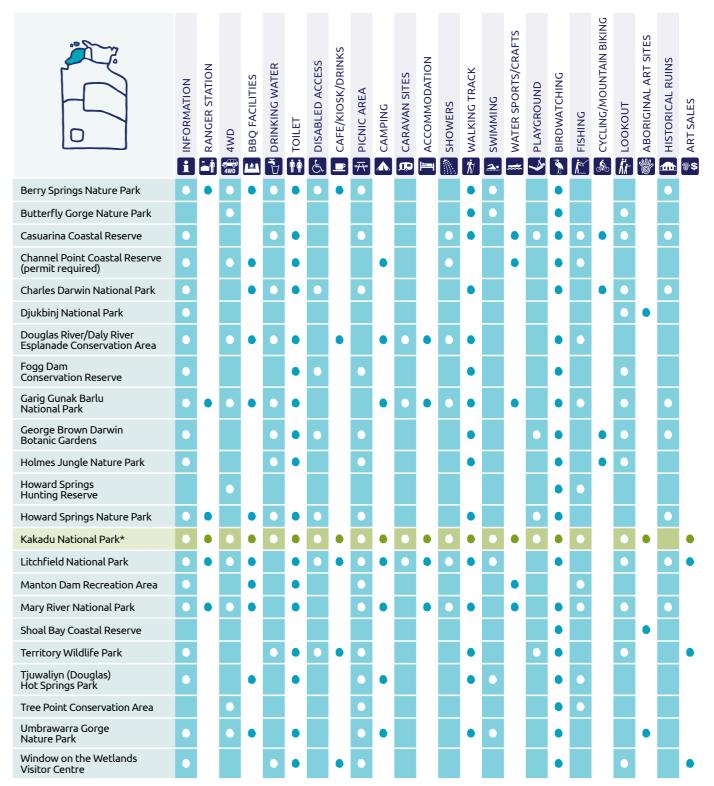
To really make the most of this drive, we highly recommend adding on extra nights in locations such as Alice Springs, Kings Canyon, Uluru, Tennant Creek and Katherine.



Book your NT Parks Passes: nt.gov.au/parks







<sup>\*</sup>Parks managed by the Australian Government



	INFORMATION	RANGER STATION	4WD	BBQ FACILITIES	DRINKING WATER	TOILET	P DISABLED ACCESS	CAFE/KIOSK/DRINKS	PICNIC AREA	CAMPING	GARAVAN SITES	T ACCOMMODATION	SHOWERS	WALKING TRACK	SWIMMING	WATER SPORTS/CRAFTS	PLAYGROUND	BIRDWATCHING	FISHING	CYCLING/MOUNTAIN BIKING	LOOKOUT	ABORIGINAL ART SITES	HISTORICAL RUINS	ART SALES
Barranyi (North Island)			4WU	•	U			_		•		_	-	//		•		<i>A</i>		[0.0]	/IA			
National Park  Caranbirini Conservation Reserve	•								•					•				•			•			
Cutta Cutta Caves Nature Park	•				•				•					•				•						
Elsey National Park	•	•		•	•	•		•	•	•	•	•	•	•		•		•	•		•		•	
Giwining/Flora River Nature Park	•		•	•	•	•			•	•			•	•	•	•		•	•					
Judbarra/Gregory National Park	•	•	•	•		•			•	•	•			•		•		•	•		•		•	
Keep River National Park	•	•		•	•	•			•	•				•				•			•	•		
Limmen Bight Marine Park					•											•		•	•					
Limmen National Park	•	•	•	•		•		•	•	•				•	•	•		•	•			•	•	
Nitmiluk National Park	•	•				•	•	•	•	•	•	•	•	•	•	•		•	•		•	•		
Attack Creek Historical Reserve	•					•				•													•	
Barrow Creek Telegraph Station	•																						•	
Connells Lagoon Conservation Reserve			•															•						
lytwelepenty/Davenport Ranges National Park	•		•	•		•			•	•					•			•					•	
Karlu Karlu/Devils Marbles Conservation Reserve	•			•		•			•	•				•				•						
Tennant Creek Telegraph Station Historical Reserve	•					•								•									•	

<sup>\*</sup>Parks managed by the Australian Government

	INFORMATION	RANGER STATION	4WD	BBQ FACILITIES	DRINKING WATER	TOILET	아 DISABLED ACCESS	CAFE/KIOSK/DRINKS	PICNIC AREA	CAMPING CAMPING	CARAVAN SITES	ACCOMMODATION	SHOWERS	WALKING TRACK	SWIMMING **	WATER SPORTS/CRAFTS	PLAYGROUND	BIRDWATCHING	EISHING	CYCLING/MOUNTAIN BIKING	LOOKOUT	ABORIGINAL ART SITES	HISTORICAL RUINS	ART SALES
Alice Springs Desert Park	•			•	•	•	•	•	•					•			•	•						•
Alice Springs Telegraph Station Historical Reserve	•	•			•	•	•	•	•					•				•		•	•		•	
Anna's Reservoir Historical Reserve	•		•							•				•				•					•	
Arltunga Historical Reserve	•	•	•		•	•			•					•				•					•	
Chambers Pillar Historical Reserve	•		•	•					•	•				•				•			•			
Corroboree Rock Conservation Reserve	•					•			•					•				•						
Napwerte/Ewaninga Rock Carvings Conservation Reserve	•					•			•					•				•				•		
Yeperenye/Emily and Jessie Gaps Nature Park	•					•			•					•				•				•		
Finke Gorge National Park	•	•	•		•	•			•	•			•	•				•			•		•	
Henbury Meteorities Conservation Reserve	•		•	•		•			•	•				•				•						
Illamurta Springs Conservation Reserve	•		•											•				•					•	
Mac Clark (Acacia peuce) Conservation Reserve	•		•															•						
N'Dhala Gorge Nature Park	•		•	•		•			•	•				•				•			•	•		
Owen Springs Reserve	•	•	•							•								•					•	
Rainbow Valley Conservation Reserve	•		•	•		•			•	•				•				•			•			
Ruby Gap Nature Park	•		•							•								•						
Tnorala (Gosse Bluff) Conservation Reserve	•		•			•			•					•				•			•			
Trephina Gorge Nature Park	•	•	•		•	•			•	•				•				•			•			
Uluru-Kata Tjuta National Park*	•	•			•	•	•	•	•					•				•			•	•		•
Watarrka National Park	•	•			•	•	•	•	•	•	•	•	•	•				•			•			
Tjoritja/West MacDonnell National Park	•	•	•		•	•	•	•	•	•	•	•	•	•	•			•		•	•			

<sup>\*</sup>Parks managed by the Australian Government





















# Festivals and events

### **JANUARY**

0000 Million Dollar Fish

#### **FEBRUARY**

0000 Million Dollar Fish Anniversary of the Bombing of Darwin

#### MARCH

Million Dollar Fish FabAlice Festival

#### APRIL

Parrtjima a Festival in Light **Ladbrokes Alice Springs** Cup Carnival Mindil Beach Sunset Market: Opening night Parramatta Eels v Brisbane Broncos (NRL)

Darwin Street Art Festival (April – September)	(
Wide Open Space	(
Thailand Grand Festival	

West Macs Monster Trail

#### MAY

Running Festival Gold Coast Suns v Western Bulldogs (AFL) Karrimanjbekkan An-me Kakadu Taste of Kakadu **BASSINTHEGRASS Music Festival** Kamfari Junk Festival Freds Pass Rural Show Nightcliff Seabreeze Festival

#### JUNE

Wintjiri Wiru

Garrmalang Festival

Tatts Finke Desert Race **Brunette Races** Alice Springs Beanie Festival

NT Writers Festival	
Gold Coast Suns v Adelaide Crows (AFL)	•
Junk Festival	
Barunga Festival	
Greek Glenti	•
BetR Darwin Triple Crown	•
Kindness Festival	•
Malandarri Festival	•
Nitro Up North	•
Darwin Pride Festival	•
Rhythm of the 90s	•
Daminmin Festival	•

#### JULY Territory Day Melbourne Demons v GWS Giants (AFL) Alice Springs Show Desert Harmony Festival

Barkly Artists Music Festival (BAMFest)

**Desert Nationals** 

Australian Outback Marathon

Daminmin Festival Darwin Fringe Festival Great Northern Darwin Cup Carnival Darwin Lions Beercan Regatta Garma Festival **Royal Darwin Show** Hala Bira **AUGUST** Great Northern Darwin Cup Desert Harmony Festival The Rotary Henley on Todd Regatta Redback MTB Stage Race Run Larapinta Telstra National Aboriginal and Torres Strait Islander Art Awards Garma Festival Darwin Festival Darwin Aboriginal Art Fair National Indigenous Music Awards National Indigenous Fashion Awards

Country to Couture

**Chariots of Thunder SEPTEMBER** Red CentreNATS Desert Mob **Desert Song Festival** Desert Festival **Bush Bands Bash** Katherine Bird Festival Numburindi Festival Darwin International Film Festival **Darwin Street Art Festival** Nitmiluk Festival Kakadu Bird Week **OCTOBER** Kakadu Bird Week Alice Springs Desert Festival Mindil Beach Sunset Market: Closing night Million Dollar Fish Competition opens

Million Dollar Fish	••••
Darwin International Laksa Fe	estival •
DECEMBER	
Million Dollar Fish	•••
Carols by Candlelight	• •
New Year's Eve at Darwin	
Waterfront	
Waterfront	
Darwin region	
Darwin region     Kakadu	

Alice Springs region

Whole of Territory

For up-to-date information visit

northernterritory.com/events

Uluru

**NOVEMBER** 

Disclaimer: Tourism NT provides event, festival and product listings to facilitate tourism operators and consumers connecting and booking products or services directly with each other. Tourism NT does not endorse certify or warrant the quality of the product and services offered by third parties or their agents. You round recision about the reliability of the information and the suitability, condition and legality of the service or product on offer. Tourism NT accepts no legal liability whatsoever in regard on any listings, any linked site or booking made.

East Arnhem Live

